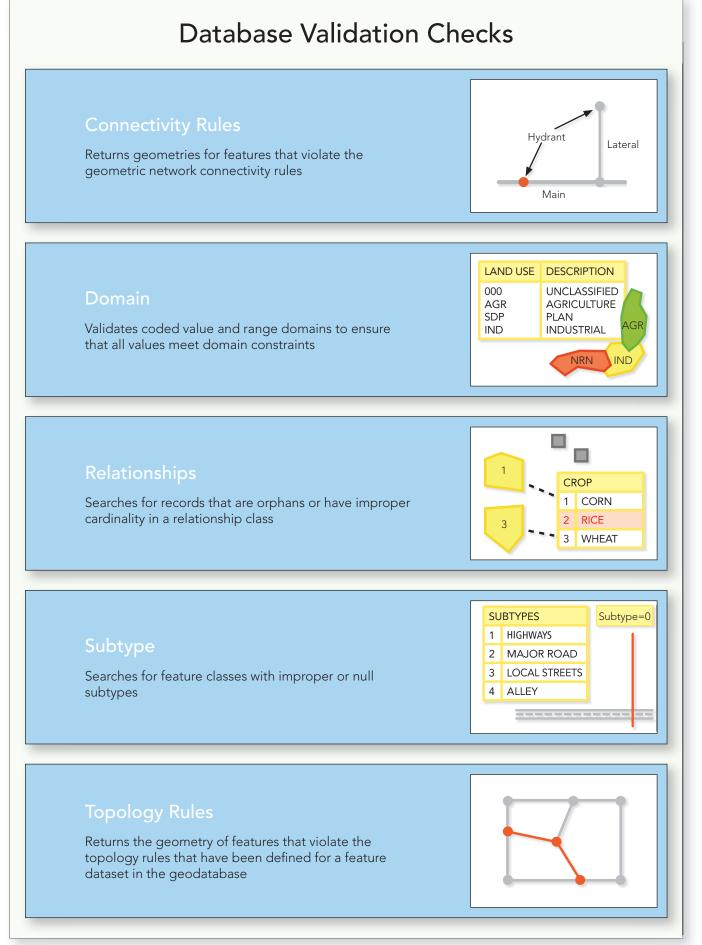
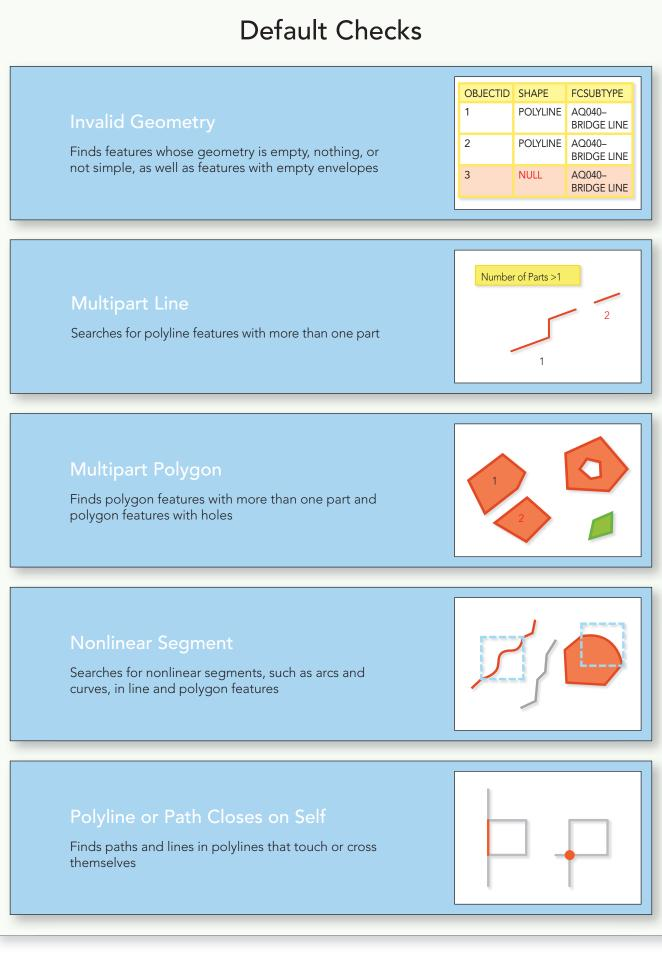
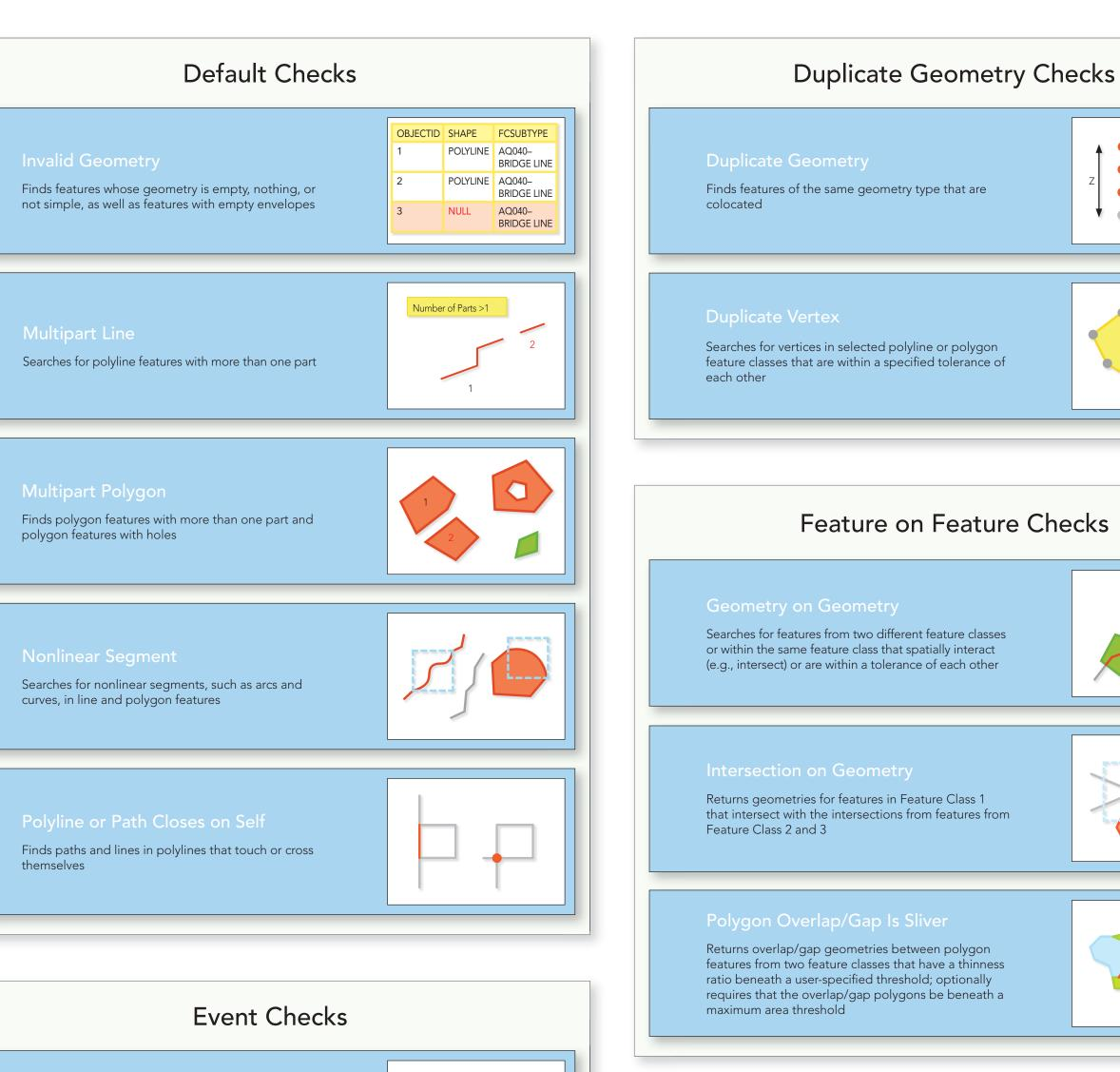
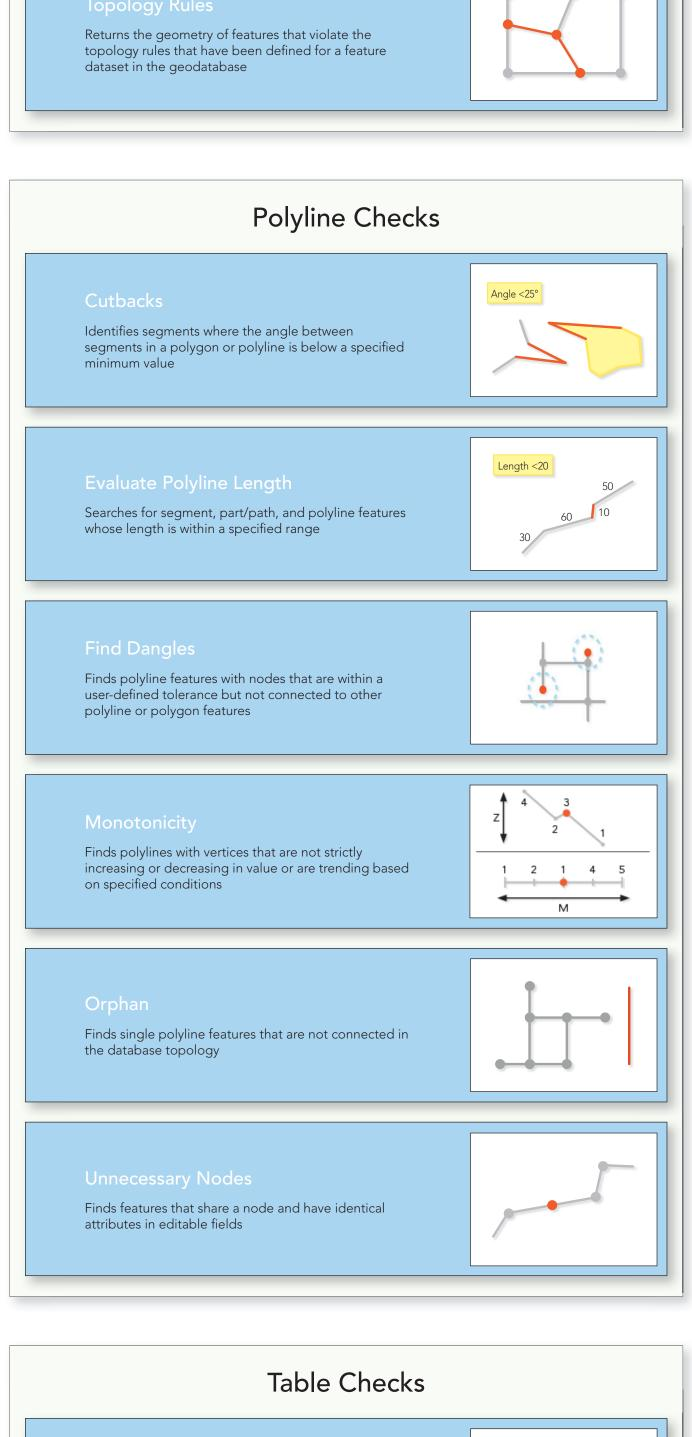


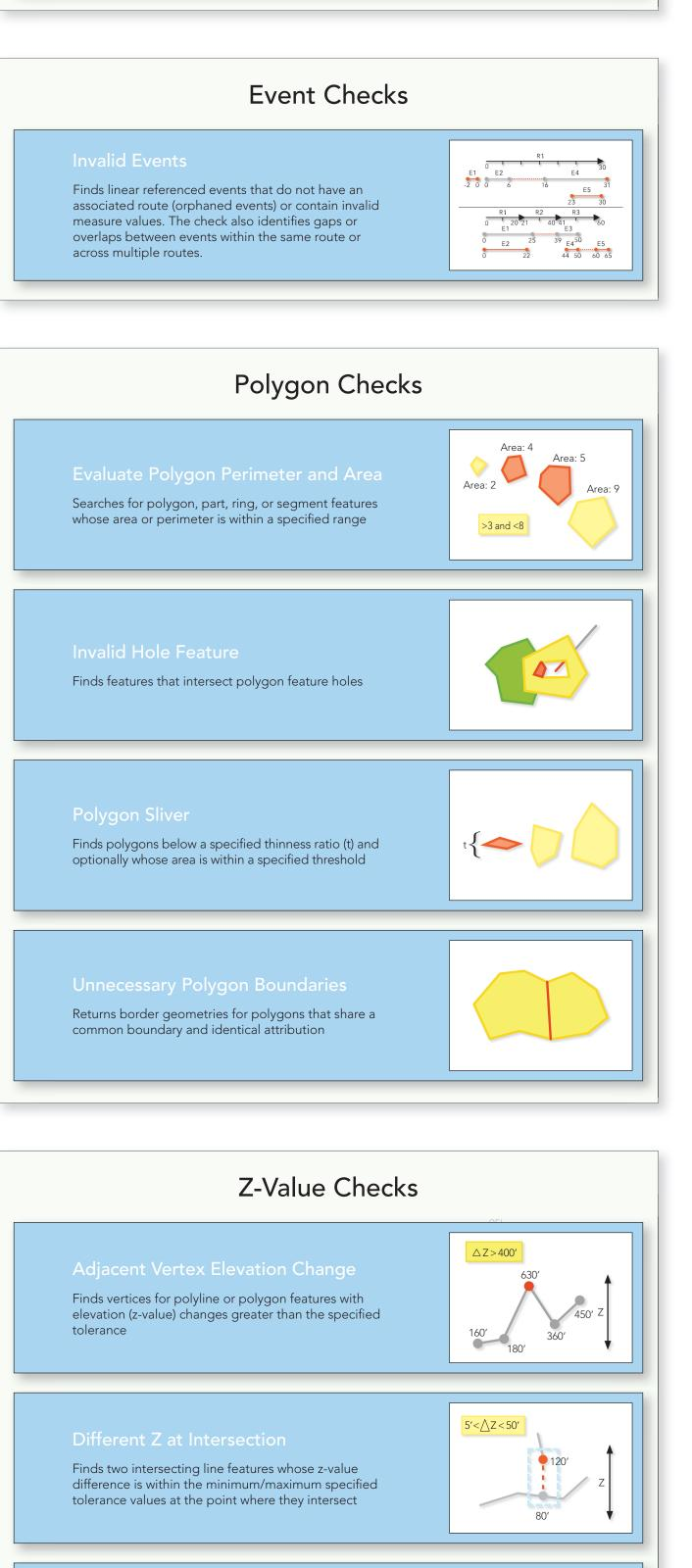
esri ArcGIS Data Reviewer Checks

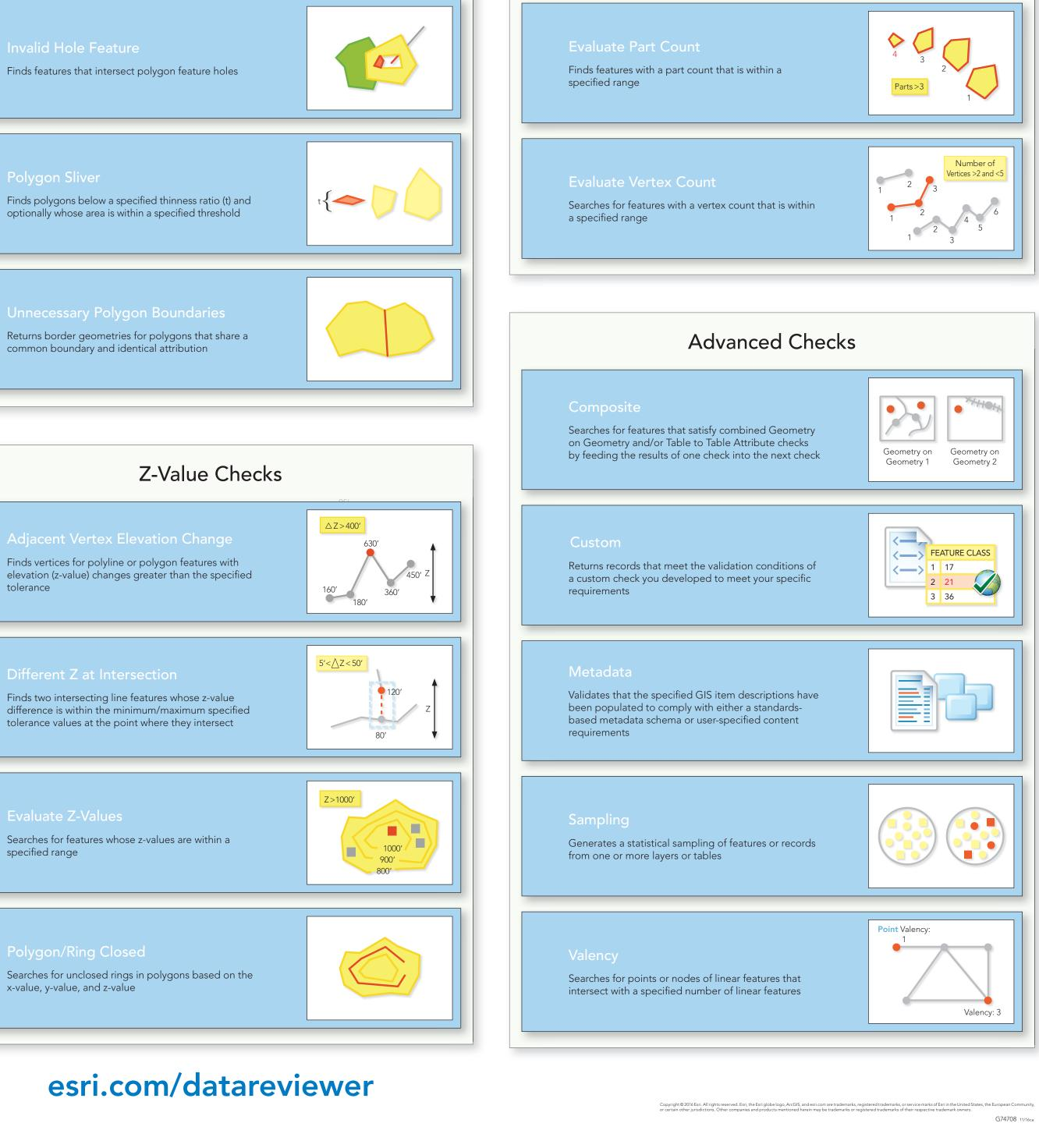












Spatial Parameter Evaluation Checks

Returns features where the extent properties (x and y)

Finds vertices for polyline features in one feature class

that intersect polyline or polygon features in a second

feature class a specified number of times

are within specified parameters

